# I AM INUIT

FEB. 24 - SEPT. 17







FEB. 24 - SEPT. 17 ANCHORAGE MUSEUM

MAY 8 - MAY 31 UNIVERSITY OF ALASKA FAIRBANKS ART GALLERY





# I AM INUIT

### LEARN MORE AT IAMINUIT.ORG

- - -

I AM INUIT is a project of the Inuit Circumpolar Council and the Anchorage Museum and is made possible, in part, by:

Alaska Dispatch News

Maniilaq Association

The Alaska Humanities Forum

NANA Regional Corporation

Arctic Slope Regional Corporation

The Oak Foundation

Kawerak, Incorporated

Drawings by Becka Olson

FEB. 24 - SEPT. 17 ANCHORAGE MUSEUM

MAY 8 - MAY 31 UNIVERSITY OF ALASKA FAIRBANKS ART GALLERY

iaminuit.org

# NOTES

































#### TAKE NOTE OF WHAT YOU SEE

Explore I AM INUIT online or in the galleries.

What do you notice? Sketch a detail of an image. Write down a question that comes to mind when you look at a photograph.

Make this space your own for your observations and reactions.





The Indigenous peoples living in areas of Alaska, Greenland, Northern Canada, and Russia.

For over 5,000 years, Inuit peoples have lived in circumpolar regions of the world. Inuit culture thrives today, with approximately 160,000 Inuit living throughout the Arctic. In the exhibition I AM INUIT, artist Brian Adams connects the viewer to Alaskan Inuit people [Inupiat, Yup'ik, Cup'ik, and St. Lawerence Island Yupik] through images and stories.

#### **HOW TO EXPLORE:**

Whether visiting the exhibition in the gallery or online, here are some tips for exploring I AM INUIT and using this journal.

Slow down and look closely. Each picture has a story to tell.

Ask questions. Be curious about details. Find out more at iaminuit.org.

Make this journal yours. You don't have to follow the prompts. Use the pages to draw, write, and note in your own way.

Share. Tell a friend, a family member, or mentor about your experience.



The United States is an Arctic nation because Alaska lies above the Arctic Circle. For the people who reside in Alaska's Arctic, place is not a curiosity, nor is it an untouched wilderness. It is home. Four million people live in the Arctic today.

I AM INUIT is an Inuit Circumpolar Council Alaska project that seeks to connect the world with Alaskan Inuit (Inupiat, Yup'ik, Cup'ik and St. Lawrence Island Yupik) and the Arctic through common humanity.


Beginning in 2015, photographer Brian Adams traveled to Alaskan Arctic villages to document portraits and stories of people, as well as the landscape, as a way to promote understanding, and to connect many people outside the region to the Arctic.

Places represented include Quinhagak, Teller, Shungnak, Utqiaʻgvik, Point Hope, Wainwright, Anaktuvuk Pass, Kaktovik, Kotzebue, Buckland, Noorvik, Noatak, Nome, Shishmaref, Shaktoolik, White Mountain, Bethel, Hooper Bay, Alakanuk, and Tuluksak, as well as more urban places like Anchorage.

Photos and stories are also shared on I AM INUIT's social media pages (Facebook, Twitter, Instagram and Tumblr), and on a website dedicated to the project: www.iaminuit.org.

Artist Brian Adams takes photographs of places where people live and make their homes. Create an image of a place where you feel most at home. Notice that overlaying the self-portrait will put you in this place!


# AMMASSALIK MAP



Carved wooden maps like these have been used by Inuit in Greenland to map the coastline. These maps are meant to be held and touched. Maps like these might be used with a detailed story or a drawing in the snow to share information about an important place. How is this map similar or different from maps you have seen and used?

Artist Brian Adams creates portraits of his subjects by taking photographs and documening personal stories. Create a portrait of yourself with drawing, writing, or both.

# **KEY TERMS**



[drying racks]: Racks made of birch bark, used

to dry out meats and skins.

[arctic circle]: An imaginary circle around

the Earth, about three quarters away from the equator to the

North Pole.



[sour dock leaves]: Iñupiaq name qaugap:

Slightly toothed green leaves.

# CIRCUMPOLAR NORTH



Inuit peoples live throughout the circumpolar north, as the map shows.

# MAPPING ACTIVITY

Maps can take many different shapes and forms. How do you represent your world? Create your own map of the place in which you live.

# **KEY TERMS**



[ulu] (/'ooloo/): Short-handled knife with a

crescent-shaped blade. Used to

chop, carve, and skin.

[muktuk] (/'mək,tək/):

The skin and blubber of a whale.

[ice cellar]: Iñupiaq ice cellars are dug

into the permafrost and are used to store traditional foods

throughout the year.




[kuspuk] (/'kas.pak/):

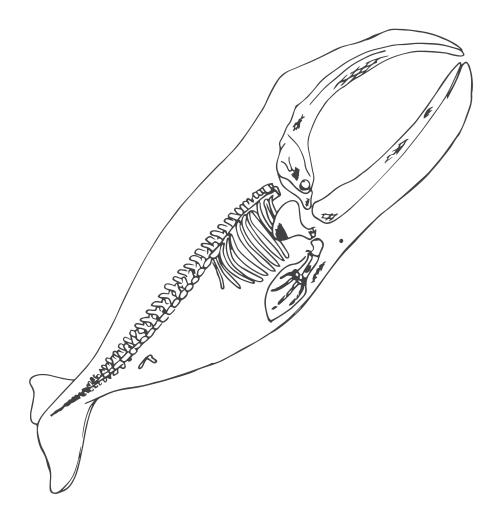
An over-shirt with a large

pocket and hood.

Invite a friend or family member to share a story about a place where they feel at home. Document that story through writing, drawing, or both.



# **BOWHEAD WHALE**



Subsistence hunting of the bowhead whale is important to Inuit people. Inuit living in Alaska hunt the whale in the spring as the whale migrate north, and in the fall from skin boats, or umiaks, as the whales return south. A successful whale hunt is cause for great celebration. Growing to be as large as 59 feet, the bowhead provides meat and muktuk for the entire community. The baleen and bone are also used for creating tools and art.

### **KEY TERMS**

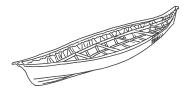


[parka] (/'pärkə/): Winter coat with a hood, usually

lined in fur. Traditionally made from caribou or seal skin.

[subsistence]: Use of wild, renewable resources

from the land by individuals, families and communities for food, shelter, fuel, and other essential needs that are fundamental to a way of life.



[umiak] (/ōō mē,ak): Traditional Iñupiaq boat made with skin stretched over a wooden frame.

Who are you?

